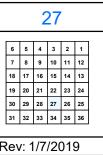

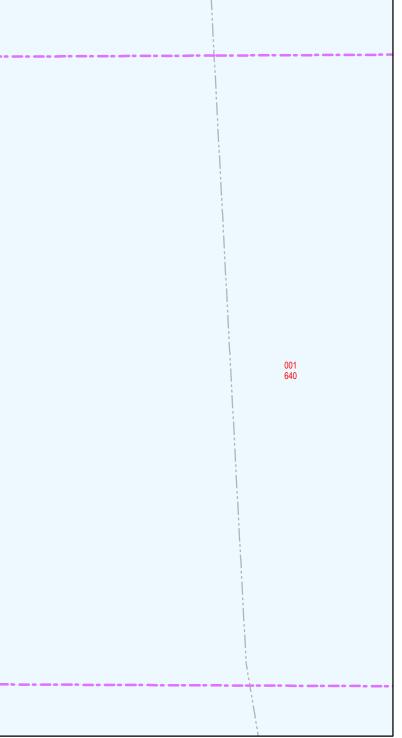
NOTES	This map is for assessment use only and does NOT represent a survey. No liability is assumed for the accuracy of the data deliniated herein. Information on roads and other non-assessed parcels may be obtained from the Road Document Listing in the Assessor's Office. This map is compiled from official records, including surveys and deeds, but only contains the information required for assessment. See the recorded documents for more detailed legal information.			ASS	SESSOR'S PARCELS - CLARK COUNTY, NV. Briana Johnson - Assessor			8 T21S R58E		<b>۲58E</b>	SEC.	
					SUB BOUNDARY AIR SPACE PCL PM/LD BOUNDARY RIGHT OF WAY P	CONDOMINIUM UNI	IT 001 ROAD ID NUMBER 001 PARCEL NUMER		135	136	137	
				Z		RIGHT OF WAY PCL	1.00	1.00 ACREAGE 202 PARCEL SUB/SEQ NUMBER PB 24-45 PLAT RECORDING NUMBER 5 BLOCK NUMBER	166	165	164	
			LEG				PB 24-45		173	174	175	
	USE THIS SCALE(FEET) WHEN MAP REDUCED FROM 11X17 ORIGINAL 0 100 200 400 600 80	00	MAF		HISTORIC PM/LD BOUNE SECTION LINE	DARY	5	LOT NUMBER GOV. LOT NUMBER	Sca	le: 1" :	= 800'	F

001 640	001	
	001 640	



MAP	AL	L SE	С
8	4	8	4
5	1	5	1
6	2	6	2
7	3	7	3
8	4	8	4
5	1	5	1





## TAX DIST 103